

NOAA FISHERIES SEFSC

Coordination efforts to address cross-jurisdictional fisheries management issues

Kevin Craig and Todd Kellison NOAA Southeast Fisheries Science Center

SAFMC Meeting Dec 2023

NMFS Atlantic Coast Science Coordination Workshop

- August 2021
- Rationale: changing climate, ocean ecosystems, and species distributions
- Objectives:
 - Assess the degree of coordination of NMFS science activities along the Atlantic Coast
 - Identify opportunities to strengthen coordination and related support for fisheries and protected species management
- Participants (> 80)
 - <u>NMFS (SEFSC and NEFSC)</u>
 - NEFMC, MAFMC, SAFMC and ASMFC
 - State agency staff representing key data collection efforts
 - Academia & industry
- First formal cross-regional coordination effort



NMFS Atlantic Coast Science Coordination Workshop

• Areas of focus

- Fishery-independent surveys
- Fishery-dependent surveys
- Coastal shark surveys and science
- Protected species marine mammals and sea turtles
- Social sciences and human dimensions
- Stock assessments
- Fishery management perspectives
- State of the Ecosystem (SOE) and Ecosystem Status Reports (ESR)




NMFS Atlantic Coast Science Coordination Workshop

- Workshop summary and recommendations described in a NOAA Technical Memo
 - Saba V. and Kellison T. 2023. Summary Report NMFS Atlantic Coast Science Coordination Workshop August 17-19, 2021 US Dept Commer Northeast Fish Sci Cent Tech Memo 306. 44 p.
- Cross-regional coordination occurring across all workshop areas of focus, with considerable scope for strengthening coordination
- Coordination challenges, opportunities, priorities, key needs
 - Fishery-independent surveys
 - Fishery-dependent surveys
 - Coastal shark surveys and science
 - Protected species marine mammals and sea turtles
 - Social sciences and human dimensions
 - Stock assessments
 - State of the Ecosystem (SOE) and Ecosystem Status Reports (ESR)
 - Fishery management perspectives



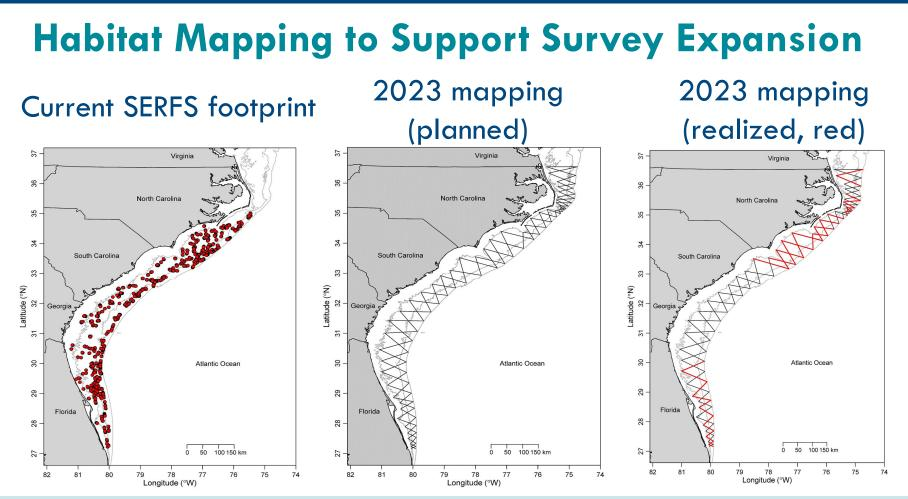
Habitat Mapping to Support Survey Expansion

- SERFS fishery independent trap-video survey
- Samples reef fish on hard bottom habitat on the continental shelf and shelf break
- Spatial extent: Cape Hatteras to St. Lucie Inlet, FL)
- SAFMC jurisdiction from NC-VA border to FL Keys
- Supports multiple stock assessments in the region









NOAA FISHERIES

U.S. Department of Commerce | National Oceanic and Atmospheric Administration | National Marine Fisheries Service

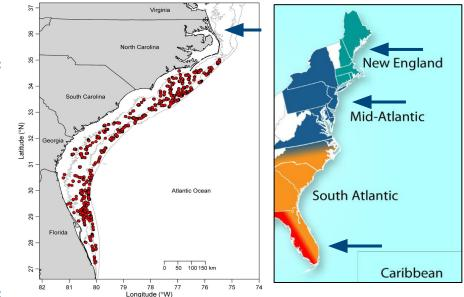
Additional SERFS spatial expansion?

<u>Southward</u>

- Logistics and cost planning
- Challenges coral habitat; currents
- Requires additional funding or reallocation of resources

<u>Northward</u>

- Active, ongoing discussions with NEFSC
- Spurred by wind energy development; interest in implementing trap-video survey in Mid-Atlantic and New England waters to enable sampling within versus outside of wind energy development areas
- Challenges habitat, visibility
- Requires additional funding or reallocation of resources





South Atlantic Deepwater Longline (SADL) Survey

- Cooperative survey with industry
- Initiated in 2020
- Multi-species with focus on blueline tilefish, golden tilefish, and snowy grouper
- 75-366 m depth
- 4 zones (NC/VA border to Tortugas)
- SSC review in Oct 2023



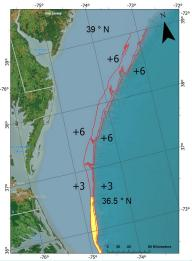




SADL Expansion

2023: Expanded into Mid-Atlantic waters

- Enhance data for assessments
- Inform allocation (e.g., blueline)
- Adjoins southern limit of Mid-Atlantic golden tilefish survey
- Address potential shifting distributions



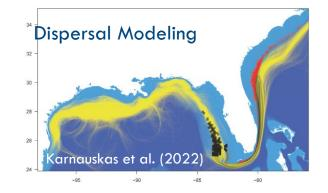
OAA FISHERIES

2022 Survey footprint

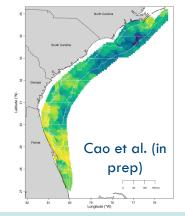
2023 Survey footprint

Other Cross Jurisdictional Activities

- Vessel and dealer data collections coordinated between HMS, GARFO, and the SEFSC
- Participatory workshops with fishermen (e.g., Mahi-mahi)
- Species distribution modeling (e.g., snapper-grouper, dolphinfish)
- Exploratory analyses of NEFSC trawl data and coastwide MRIP data
- Connectivity between Gulf and South Atlantic (e.g., dispersal modeling of red snapper and scamp)



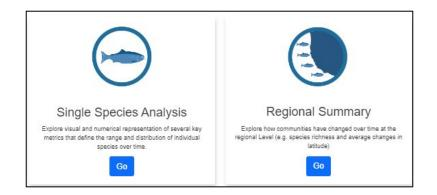
Multispecies distribution modeling





The NMFS Distribution Mapping and Analysis Portal (DisMAP)

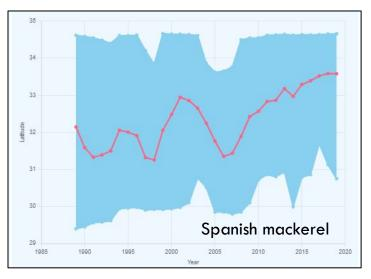
DisMAP is: A national online portal that provides easy access to information to track and understand distributions of marine species in the U.S. Marine Ecosystems.



South Atlantic:

- Data currently limited to SEAMAP Coastal Trawl Survey
- Planned: addition of SERFS (trap-video) data





https://apps-st.fisheries.noaa.gov/dismap/



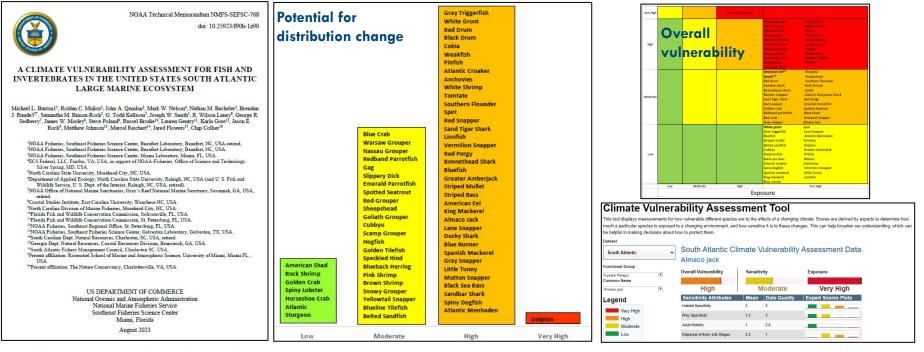
Climate, Ecosystems, and Fisheries Initiative (CEFI)

- Cross-NOAA effort to build a nationwide, operational ocean modeling and decision support system to reduce impacts, increase resilience, and help adapt to changing ocean conditions
- Provide decision-makers with information needed to prepare for and respond to changing climate and ocean conditions
- New capacity within SEFSC:
 - Social sciences modeler
 - Regional ocean modeler
 - Climate-enhanced stock assessment and management strategy coordinator
 - Species distribution spatial modeler
- Coordination with NMFS HQ and across NMFS Science Centers to maximize effectiveness





South Atlantic Climate Vulnerability Assessment



https://www.fisheries.noaa.gov/resource/document/clima te-vulnerability-assessment-fish-and-invertebrates-united-s

tates-south



https://www.fisheries.noaa.gov/data-tools/climate-vulnerability-a

ssessment-tool

