SEAMAP-SA DATA MANAGEMENT

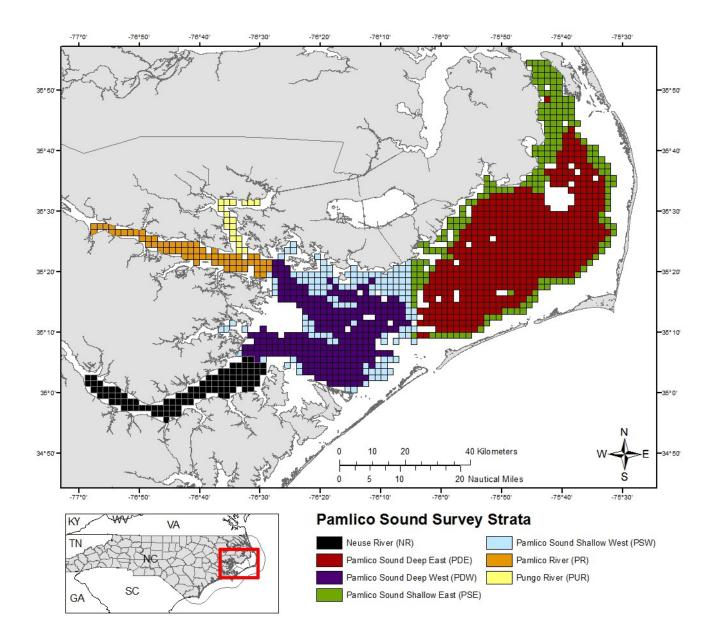
Current and Future Online Data Systems Tracey Smart South Carolina Dept. of Natural Resources smartt@dnr.sc.gov

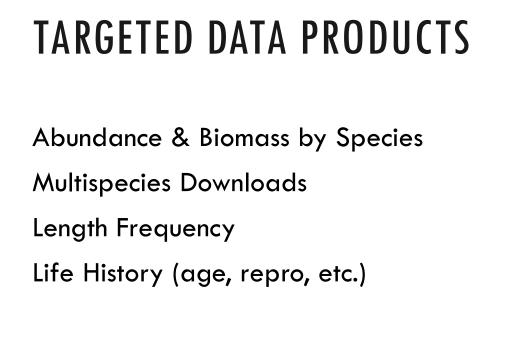
SURVEYS INCLUDED

Coastal Trawl Survey (SCDNR) Coastal Longline Survey (GADNR, SCDNR, NCDMF)

Pamlico Sound Survey (NCDMF)

Southeast Reef Fish Survey (SCDNR & SEFSC)



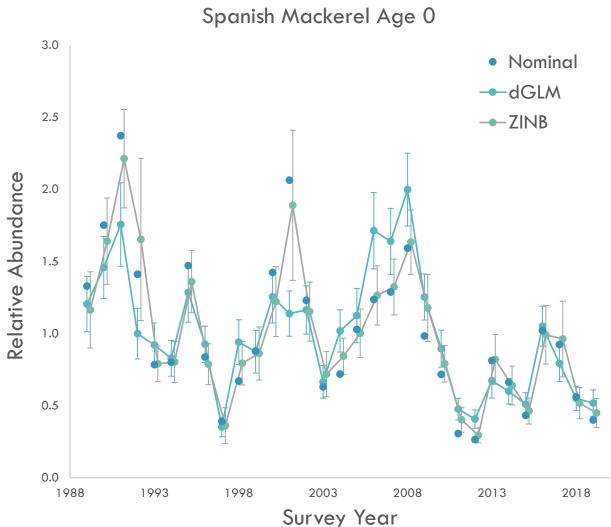


New Data System:

Tagging

Sea Turtles

Diet



SEAMAP-SA ONLINE DATABASE

Iteration 1 (Active)

Developed and maintained by SCDNR IT

All funded SEAMAP-SA Surveys

One shared structure

Administrator Interface for data& code table importation & deletion

User-driven queries by Survey and Data Type

Metadata on SEAMAP.org

User tracking

Type of Data: Choose Data to Download	Y Data Turac	
Choose Data to Download	Data Types	
Event Information		
Abundance and Biomass	2 available options	
Length Frequency	INNER	<u> </u>
Individual Specimen	OUTER	•
Tagging Information		
no selected option	32 available options	P 🕒
	1989	
	1990	
	1991	
States:	1000	
no selected option	4 available options	20
	FL	4
	GA	
	NC	
Latitude Range:		
no selected option	428 available options	9 🕒
	28.75	4
	28.76	
	28.77	
C		
Seasons:		
no selected ontion	3 available ontions	

SEAMAP-SA ONLINE DATABASE

Iteration 2 (Under Development

Developed and maintained by Axiom DS

Hosted within SECOORA Data Portal

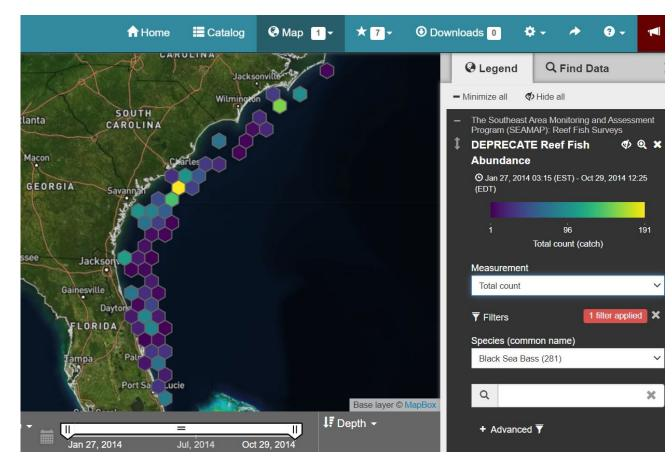
All funded SEAMAP-SA Surveys

Administrator Interface for data & code table importation & deletion

User-driven queries by Survey and Data Type

User-driven data summaries and comparisons among SEAMAP-SA Surveys & other SECOORA data

Metadata zipped with data download



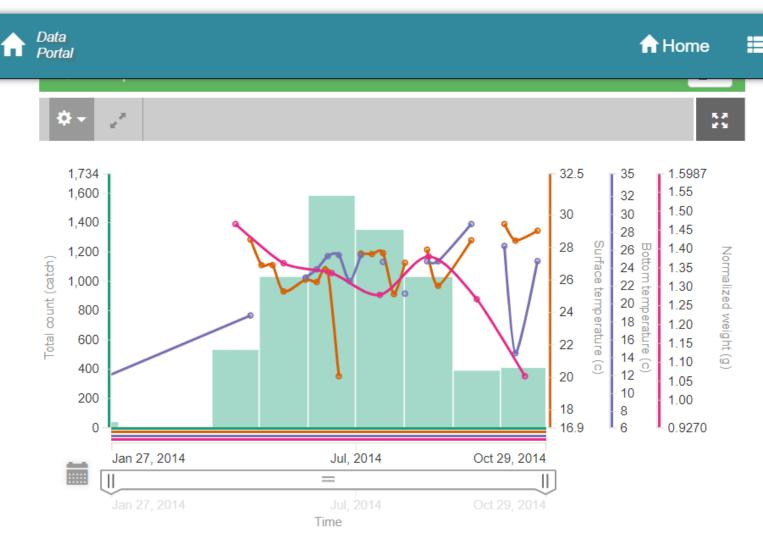
User tracking

WHY MIGRATE?

SECOORA mostly physical data limited biological data Capabilities: summarization visualization mapping download raw data

cross comparison of data sets

SECOORA Southeast Coastal Ocean Observing Regional Association



DATA PROCESSING RESPONSIBILITIES

Each survey maintains and provides their data annually (Spring)

Queries or programs to translate to SEAMAP-SA formats

SCDNR checks format data for online system compatibility

SCDNR uploads and imports into online system

SCDNR deletes and replaces as needed for corrections

Metadata:

Each survey provides updates as needed to SCDNR/ASMFC for website (or download package in new system)

CHALLENGES

Ownership and Branding Responsibility for Updates Programmers in Demand